

CAMS Solar Radiation Service, variability-based evaluation and service evolution to other parts of globe

Faiza Azam, Jethro Betcke, Marion Schroedter-Homscheidt, Mireille Lefèvre,

Yves-Marie Saint-Drenan, Laurent Saboret, Stéphane Andrietti

► To cite this version:

Faiza Azam, Jethro Betcke, Marion Schroedter-Homscheidt, Mireille Lefèvre, Yves-Marie Saint-Drenan, et al.. CAMS Solar Radiation Service, variability-based evaluation and service evolution to other parts of globe. ESA Living Planet Symposium 2022, May 2022, Bonn, Germany. 2022. hal-03937827

HAL Id: hal-03937827 https://minesparis-psl.hal.science/hal-03937827

Submitted on 13 Jan 2023 $\,$

HAL is a multi-disciplinary open access archive for the deposit and dissemination of scientific research documents, whether they are published or not. The documents may come from teaching and research institutions in France or abroad, or from public or private research centers. L'archive ouverte pluridisciplinaire **HAL**, est destinée au dépôt et à la diffusion de documents scientifiques de niveau recherche, publiés ou non, émanant des établissements d'enseignement et de recherche français ou étrangers, des laboratoires publics ou privés.



CAMS Solar Radiation Service, variability-based evaluation and service evolution to other parts of globe

Faiza Azam¹, Jethro Betcke¹, Marion Schroedter-Homscheidt¹, Mireille Lefevre², Yves-Marie Saint-Drenan², Laurent Saboret³, Stéphane Andrietti³ ¹German Aerospace Center (DLR), Institute of Networked Energy Systems, Oldenburg, Germany; ²MINES Paris, France; ³Transvalor, France faiza.azam@dlr.de

CAMS Solar Radiation Service

Copernicus Atmospheric Monitoring service (CAMS) offers Solar radiation services (CRS) providing information on surface solar irradiance (SSI). The services meet the needs of European and national policy development and the requirements of partly commercial downstream services in the solar energy sector for e.g. planning, monitoring, efficiency improvements, and integration of renewable energies into the energy supply grids. CRS is provided by DLR with the SoDa team MINES Paris and Transvalor and with FMI (Finnish Meteorological Service).

1988 and 1989



CAMS 4.0 (o

al. 2015 (cloud confidence level)

0.20 for water/mixed phase clouds


Re-trained bias correction

Time-dependent updated calibration coefficients

from KNMI based on Meirink et al. 2013 & updates

Data characteristics

- Feb. 2004 upto 2 days behind real time, online Global, Diffuse, Direct & Direct normal irradiation • Temporal resolution: 1 min, 15 min, 1 hour, 1 day, 1 month
- · Global coverage for clear sky parameters and total-sky radiation time series and gridded data for Europe/Africa/Middle East
- Expert mode with all input parameters used and data provided with and without bias correction



2

3

time of the day

10 n

ty classes 1-8

ND

Ground based variability classes

- DNI has greater sensitivity to clouds cloud free compared to GHI
 - 8 variability classes are defined based on ground-based 1-minute-resolved thin cirri & aeros DNI patterns
 - Automatic classification is possible from ground-based direct irradiance time series, sky cameras and using cloud mask from satellite
 - Method ground based variability classes: Schroedter-Homscheidt, et al., Meteorol. Z., DOI:10.1127/metz/2018/0875

Bias correction Validation

Calibration

Cloud retrieval

Circumsolar correction

MS 3.2 GHI, DNI MS 4.0 GHI, DNI no bias corr CAMS 4.0 GHI, DNI CAMS 4.0 GHI, DNI

Empirical multiplication factor

AMS 3.2 (pre


Reflectances as provided by EUMETSAT

- Variable classes based assessment of all-sky SSI · Data used (year 2015):
- Ground based variability classes time series: CAMS GHI & DNI for versions 3.2 and 4.0; BSRN & Enermena stations GHI and DNI as reference
- · Percental relative mean bias (pMBD) are shown
- CAMS 4.0 vs CAMS 3.2:
- quality of CAMS Radiation Services improved significantly
- some stations in desert regions: increased DNI bias under 'variable cloud conditions', but very small number of occurrences
- Current operational version, CAMS 4.0:
 - bias correction as a post processing is not effective anymore for GHI, it was mainly correcting instrument calibration errors
- GHI: both aerosol and thick cloud dominated cases are made worse but compensate each other
- Decision: bias correction scheme will be removed in CAMS 4.5
- DNI: variable cloud situations are made worse

Service extension to other parts of globe

- In the previous CAMS-72 project (2019-2021), a feasibility study was performed for the extension of CRS to other parts of the globe using the third generation of geostationary satellite instruments as Geostationary Operational Environmental Satellite 16 (GOES-16) by NASA and NOAA and HIMAWARI-8 Advance HIMAWARI Imager (AHI) by Japan Meteorological Agency (JMA). The evaluation of the results was in line with the literature on using these instruments in the retrieval scheme.
- One of the objective of the current CAMS2-73 project is the service provision in the HIMAWARI field of view
- · AHI data acquisition: For the online processing chain, near real time data available from EUMETSAT's EUMETCast is used. For the offline processing of the historical data, Austrailian Bureau of Meteorology's (ABOM) archive data or the previously downloaded EUMETCast data is used.
- AHI has 16 bands. For all-sky, APOLLO-NG is currently using the full disk data in 2 km spatial resolution and in the full temporal resolution of 10 minutes for bands 3, 4, 5 , 13 and 15.
- · HIMAWARI is currently being integrated in the CRS operational processing chain at DLR and Transvalor.
- Japan region 2000 x 1000 2.5 0.5 - 2.0 1000 x 1000 0.5 - 2.0 Target area 1000 x 500 0.5 - 2.0 Landmark area 0.5

Full Disk



References

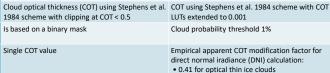
bel et al., 1989: Optical Properties of Clouds Derived from Fully Cloudy AVHRR hosphäre, Vol. 62, No. 3, pp. 165-171, August 1989 er et al., 2015: VOLLD (NG – a probabilistic Interpretation of the APOLLD legac tos. Mess. Rich. 8, 4155-4170 vre et al., 2013: MCClear. a new model estimating downwelling solar radiation at gro eroretation of the APOLLO legacy for AVHRR heri

et al., 1984: A S sed to Improve Cloud Absorption, Journ. Atm. Scienc., Vol 41 scheidt, M., et al., 2018: Classifying gn

Acknowledgments ted by the CAMS

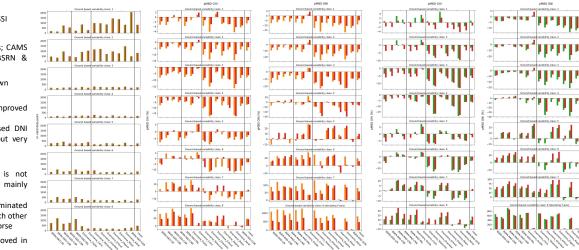
of Meteorology's (ABOM) and EUMETSAT for HIMAWARI data pro permena for the ground measurements of GHI and DNI data





CAMS Radiation Scheme (recent improvements)

APOLLO, binary cloud mask based on Kriebel et al. APOLLO-NG, probabilistic cloud mask from Klüser et



0.5 - 2.0

10