

Benefit of GEOSS Interoperability in Assessment of Environmental Impacts Illustrated by the Case of Photovoltaic Systems

Lionel Ménard, Isabelle Blanc, Didier Beloin-Saint-Pierre, Benoît Gschwind, Lucien Wald, Philippe Blanc, Thierry Ranchin, Roland Hischier, Simone Gianfranceschi, Steven Smolders, et al.

▶ To cite this version:

Lionel Ménard, Isabelle Blanc, Didier Beloin-Saint-Pierre, Benoît Gschwind, Lucien Wald, et al.. Benefit of GEOSS Interoperability in Assessment of Environmental Impacts Illustrated by the Case of Photovoltaic Systems. IEEE Journal of Selected Topics in Applied Earth Observations and Remote Sensing, 2012, 5 (6), pp.1722 - 1728. 10.1109/JSTARS.2012.2196024 . hal-00741569v2

HAL Id: hal-00741569 https://minesparis-psl.hal.science/hal-00741569v2

Submitted on 10 Jan 2013 $\,$

HAL is a multi-disciplinary open access archive for the deposit and dissemination of scientific research documents, whether they are published or not. The documents may come from teaching and research institutions in France or abroad, or from public or private research centers. L'archive ouverte pluridisciplinaire **HAL**, est destinée au dépôt et à la diffusion de documents scientifiques de niveau recherche, publiés ou non, émanant des établissements d'enseignement et de recherche français ou étrangers, des laboratoires publics ou privés.

Benefit of GEOSS interoperability in assessment of environmental impacts illustrated by the case of photovoltaic systems

Lionel Ménard¹, Isabelle Blanc¹, Didier Beloin-Saint-Pierre¹, Benoît Gschwind¹, Lucien Wald¹, Philippe Blanc¹, Thierry Ranchin¹, Roland Hischier², Simone Gianfranceschi³, Steven Smolders⁴, Marc Gilles⁵, Cyril Grassin⁶

Abstract— Assessment of environmental impacts of a power system exploiting a renewable energy needs a large number of geographically-dependent data and of technological data. These data are located in various sources and available in various formats. To avoid the burden of data collection and reformatting, we exploit the interoperability capabilities set up in GEOSS and combine them with other GEOSS-compliant components proposed by projects funded by the European Commission. This is illustrated by the case of photovoltaic systems. A Web-based tool links the various sources of data and executes several models to offer various impacts factors in different areas: human health, climate change, primary energy, ecosystems.

Index Terms—Environmental impacts, FP7 projects, GEOSS, interoperability, life cycle assessment, photovoltaic systems, standards.

I. INTRODUCTION

Renewable energies are considered as valuable alternatives to fossil fuels through their contribution to a significant reduction of environmental impacts in a near future [1], [2]. Environmental performances of renewable energies can be assessed thanks to Life Cycle Assessment (LCA), a useful tool dedicated to evaluate the environmental and human health impacts over all the life stages of a product by providing a "cradle-to-grave" environmental profile. Environmental performances of renewable systems are highly variable: for example CO₂ eq. emissions per kWh for wind turbines could range from 8 g/kWh to 124 g/kWh [3]. Similar variations occur for photovoltaic (PV) systems levels of CO_2 eq. emissions ranging from with 5 g CO₂ eq/kWh to 201 g CO₂ eq/kWh [4]. Environmental performances of renewable energy systems highly depend of their geo-localization [5], [6] and are driven by external factors influencing electricity production over the lifetime of installation. Although wind and solar resources, for example, appear to be abundant, technological, economic and planning issues significantly reduce the theoretical potential of energy production Numerous [7].

geographically-dependent factors and technology data are therefore necessary to assess relevant environmental performances and to support decision makers. GIS solutions are a good means to handle and exploit these multidisciplinary data [8], [9]. In practice, the situation is far from being simple: the data are located in different sources and in various formats.

Consequently, environmental performances of renewable energy systems are difficult to assess. A major step forward will be accomplished in this area if access could be provided to a simple tool that offers a comprehensive evaluation of the environmental impacts in renewable energies. This tool could be Web-based, should be able to link to the various sources of geographically-dependent and technological data needed for the impact assessment, and should be able to execute several models to offer various impacts factors in different areas: human health, climate change, water...

Interoperability has been defined as the capability of the user interface and administrative software of one instance of a service to interact with other instances of same type of services [10], [11]. GEOSS (Global Earth Observation System of Systems) addresses interoperability by providing guidance and recommendations on "interoperability arrangements" that promote the convergence of Earth observing systems. The Group on Earth Observation (GEO) is coordinating the development of GEOSS promoting interoperability among members and participating organizations.

The third phase of the Architecture Implementation Pilot (AIP-3) [12] organized by GEOSS has been an opportunity and a framework for the development of a tool targeted towards PV systems practitioners. This tool has been implemented through a scenario called "environmental impact assessment of the production, transportation and use of energy for the photovoltaic sector" [13]. The scenario aims at providing decision-makers and policy-planners with reliable and precise knowledge of several impacts induced by the various technologies used in the PV sector, and consequently at helping them in selecting the most appropriate technologies or identifying the most relevant locations for PV installations.

Several components, databases, metadata and Web services were needed to fulfill this scenario. It includes: life cycle inventories and surface solar irradiances databases; distributed catalogue enabling service discovery; Web services development and deployment framework;

¹ Center for Energy and Processes, MINES ParisTech, BP 207, 06904 Sophia Antipolis cedex, France

² Empa,ecoinvent Centre, Lerchenfeldstrasse 5 9014 St-Gallen Switzerland

³ INTECS S.p.A. Via Egidio Giannessi, I-56121 Pisa, Italy

⁴ GIM nv - Interleuvenlaan 5, 3001 Heverlee, Belgium

⁵ Spacebel – I.Vandammestraat 5-7, 1560 Hoeilaart, Belgium

⁶ Thales Alenia Space, 100 Boulevard Midi 06150 Cannes, France

community portal and geo-data visualization client. These elements were available among the partners of the group implementing the scenario and were spread over the network. GEOSS has defined interoperability arrangements to promote the use of formal, internationally-recognized, open and non-proprietary standards. Partners have agreed on these arrangements enabling the deployment and the communication workflow among contributed components and consequently permitting the reach of the goals of the scenario.

This article describes briefly the GEOSS infrastructure and GEOSS recommendations on interoperability [14], [15] that support the deployment of the AIP-3 scenario. It explains the data needed to fulfill the scenario, the models for computing environmental impact, and outputs. Finally, it provides a precise description of contributed components leveraging the GEOSS infrastructure.

II. GEOSS INFRASTRUCTURE

Providers of data and/or components wishing to promote resources in GEOSS infrastructure have to cope with a service-oriented architecture (SOA) approach as promoted by GEO in the GEOSS 10-Year Implementation Plan [16].

Nowadays, the maturity of the GEOSS Common Infrastructure (GCI) clearly emphasizes the SOA approach where contributed components interact each other through structured message exchange over the network.

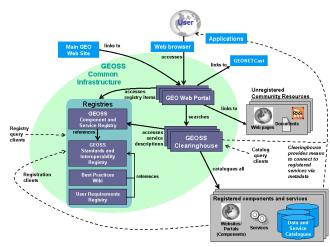


Figure 1: The GEOSS Common Infrastructure (GCI)

The GCI includes core components and functions that link the various GEOSS resources together. As illustrated in Fig. 1, the GCI provides three major capabilities:

• registration of GEOSS components, services, standards, requirements and best practices through several Service Registries;

• a common search facility, known as the GEOSS Clearinghouse, that simplifies search across all offered and registered resources;

• a GEO Web portal that provides human users with a "one stop" access to all GEOSS resources.

User will browse, query and retrieve information available in GEOSS by using the GEO Web Portal. The GEO Web Portal (http://www.geoportal.org) provides the single official 'front door' to access GEOSS resources.

In distributed environment architecture, resources belong to and are hosted by resources providers. Resources providers need to ensure that access to their resources complies with GEOSS recommendation on interoperability. GEOSS provides methodology and consistent support to help potential providers and ensure a smooth interoperable integration of their resources into the GCI. A set of transverse and reusable engineering "Use Cases" has been developed (Fig. 2) that can apply across several thematic areas.

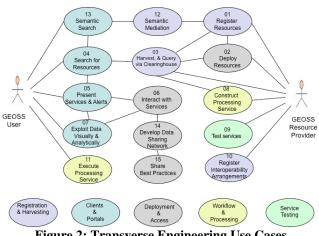


Figure 2: Transverse Engineering Use Cases

The AIP-3 scenario is described in terms of "scenario events", i.e. a detailed list of the steps that will conduct to the creation of resources and products initiated by actors using GEOSS. The steps will be accomplished through the set of existing Use Cases. As a whole, the AIP-3 scenario deals with Use Cases number 1 to 8 and 11. The first 3 scenario events out of 6 are shown in Fig. 3.

III. EVALUATION OF ENVIRONMENTAL IMPACTS

Expanding the use of LCA in the industry to support decision-making implies the development of simple and well-targeted tools. We focus here on providing such a simple tool to support decision-making for the evaluation of environmental impacts of a power system in renewable energies. Evaluating the best localization of a renewable energy system by its environmental performances would be considered as a very useful tool by policy-planners, energy operators, and more generally by decision-makers.

The tool deals with several categories of environmental damages: contribution to the greenhouse effect (so-called climate change), impact on human health, modifications created in the ecosystems, and consumption on nonrenewable resources, including primary energy. We illustrate the tool by the case of photovoltaic systems. Such systems produce electricity from solar radiation received on panels.

Steps	Description	Use Case Number (#) and Description
00	A Policy planner, an Energy Operator and /or an Installer of Renewable Energy System is <i>searching for services</i> providing value added information of the environmental impacts of the production of PV electricity on a given area. These services are discovered through the <i>GEOSS Portal</i> . The <i>GEOSS Portal</i> provides minimum information about available services and how to access them.	#4 Search for resources in Registry, Clearinghouse, Community Catalogs and Portal.
01	Based on services found at Step 00, the Policy planner accesses a Visualization Portlet integrated within the EC FP7 GENESIS Portal to initiate the environmental impacts assessment. The <i>Environmental</i> <i>impacts assessment Web Services</i> available through OGC WMS and WPS compliant interfaces for respectively visualization and value adding processes are also available for either direct machine to machine access or further integration.	 #5 User <u>presentation</u> of information about available applications and services. #8 Construct Processing Service #11 Execute Processing Service
02	The client Portlet is triggering various OGC compliant Web Services (WMS, WFS, WPS) to perform the Environmental Impacts Assessment Life Cycle Analysis (LCA). The client Portlet as well as Solar Radiation and Environmental Impacts Assessment Web Services have been previously registered in the GEOSS Catalog and Service Registry (CSR) by the Community Resource Providers. In order to allow Search & Discovery mechanism the Community Resource Providers have previously registered the OGC Web Services with the EnerGEO OGC/CSW Energy Catalog Portal. The Community Catalog Provider has created the appropriate Metadata and ingested this into the Catalog to allow harvesting by the GEOSS Clearinghouse.	 #1 Register resources in the GEOSS CSR. #8 Construct Processing Service #11 Execute Processing Service #2 #9 Deploy and Test OGC Web Services. #3 Create GEOSS compliant Metadata and Catalog for GEOSS Clearinghouse harvesting.

Figure 3: AIP-3 Scenario events excerpt (Services in italic - Products in red - Actors in orange)

IV. MODELS, INPUTS AND OUTPUTS

The workflow and the inputs, models, and outputs, which are necessary to implement the AIP-3 scenario, are illustrated in Fig. 4.

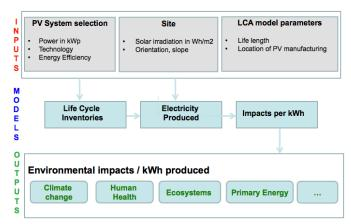


Figure 4: Data inputs, model and outputs results linkage

Decision-makers select the geographical location of interest, and the PV system (power, technology and energy efficiency, slope, orientation). The amount of electricity produced by this system during its lifetime is modeled using as inputs solar irradiation data for this site as well as the orientation and slope of the PV system.

The requested irradiation data originates from the HelioClim-3 database built by MINES ParisTech [17]. This database provides access to surface solar irradiation values for any site and any instant within a large geographical area (Europe, Africa, and the Atlantic Ocean) and a large period of time (2004 to present). The AIP-3 scenario uses monthly means of the year 2005.

The life cycle inventories of the PV system originate from the ecoinvent Centre. This Centre provides inventories of recognized quality with the database ecoinvent data v2.2 [18]. The database contains international industrial life cycle inventory data on energy supply, resource extraction, material supply, agriculture, waste management services, and transport services.

Recent and recognized methods for computing environmental impacts have been integrated in the AIP-3 Web service: IMPACT 2002+, IPCC 2007, Cumulative Energy Demand (CED), and Eco-Indicator 99 [19]. This large panel of methods provides the user with resulting quantities ranging from specific indicators to aggregated single indicator.

Finally, these inventories are converted into impacts relatively to the electricity produced over the lifetime of the system.

V.CONTRIBUTED COMPONENTS

Fig. 5 illustrates contributions of the partners. On the left side of the green dashed line are the legacy databases: HelioClim-3 and ecoinvent V2. The partners have contributed several components that exploit these databases. These components (red boxes) interact between themselves (green arrows) and the GCI. They were either an asset of a partner or contributed in the framework of two projects funded by the FP7 research program of the European Commission: GENESIS [20] and EnerGEO [21]. The components and services include:

• an OGC (Open Geospatial Consortium) CSW (Catalogue Service for the Web) catalogue;

• OGC/WPS (Web Processing Service) and OGC/WMS (Web Map Service) Services [22]-[26] deployed on the GEOSS registered community portal: webservice-energy.org;

• the GENESIS Legacy Toolbox for implementing and

deploying the OGC WPS;

• a generic portal and a WebGIS client or "helper application".

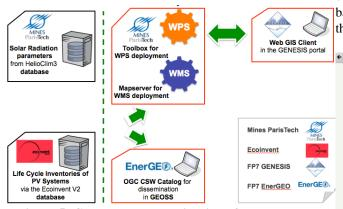


Figure 5: Components: contribution of partners

Figure 6 is a wiring diagram that illustrates how the various components are linked together starting from a user "search and discovery" on the GEO Portal to the use of the WebGIS client (visualization portlet).

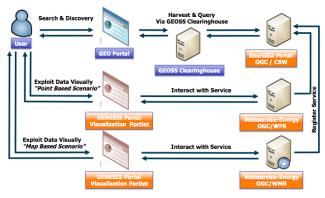


Figure 6: Wiring diagram of the energy scenario

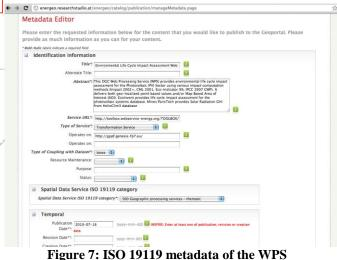
Figs 5 and 6 illustrate the key contributed components: the CSW Catalogue, the GENESIS Legacy Toolbox, and the WebGIS client. These three components ensure the full interoperability of the resources provided by the partners inside the global GEOSS Common Infrastructure. They are detailed hereafter.

A. The OGC/CSW Catalogue

Catalogue is a key element in direct relation with GCI components such as the Clearinghouse and Component and Service Registry. On the one hand catalogue allows the search, discover of and access to available data and services (the search-find-bind paradigm). On the other hand it offers to data providers a perfect framework to describe their resource using standard metadata. Metadata records describing provider's resources are stored in this catalogue. After registration in the Component and Service Registry, the Clearinghouse periodically harvests the catalogue content. Once harvested, content of metadata records are exposed to the search and discovery from the GEO Portal.

The EnerGEO catalogue (http://energeo.researchstudio.at) is a GEOSS-registered catalogue providing links to resources on energy and environment. It is based on OGC

CSW 2.0.2 standard and metadata records are implemented using the ISO 19119 metadata standard [27]. This catalogue is used to disseminate the OGC WPS and WMS used in the energy scenario. Figure 7 shows the interface of this Webbased catalogue for editing metadata of the WPS performing the assessment of environmental impacts.



"environmental impact assessment" in the EnerGEO catalogue

B. The GENESIS Legacy Toolbox for deploying OGC/WPS

Web Services offer a standard and interoperable approach to access, combine and process remote and spread resources to obtain value-added information [26]. A WPS performs assessment of environmental impacts. It implements various state-of-the-art methods for impact computation. As written earlier, these methods make use of two databases: the HelioClim-3 database of solar irradiation and the life cycle inventories of PV systems from the ecoinvent v2.02 database. We emphasize that no direct accesses to those databases have been provided as sketched by the vertical dotted line in Fig. 5.

We have used the GENESIS Legacy Toolbox to implement and deploy the WPS. The Toolbox is a configurable application released under General Public License (GPL) that facilitates the conversion of legacy applications into an OGC WPS. On the front end the Toolbox implements the WPS HTTP and SOAP binding; both approaches reported in the OGC documents 05-007r7 and 08-091r6 are supported. On the back end it can be connected via GRASS (http://grass.fbk.eu/) or shell scripts to the legacy application. The tool takes care of automatically downloading any referred remote resource and translates the incoming input parameters into variables to be used in the script that implements the service logic. The toolbox also provides a Web-based testing and monitoring tool allowing for instance to list all the incoming requests, evaluate their status and inspect the response messages.

In our scenario, we have implemented a single WPS with two operations which are in charge of handling the messages that come from the two WebGIS client applications: ExecuteProcess_computeImpactPV and ExecuteProcess_computeImpactPVMap. The first operation computes the environmental impact of PV system for up to five locations defined by their coordinates and requires the following input parameters:

Name	Туре	Abstract		
scenario	string	Selection of PV system		
method	string	Environmental impact computation method		
syslife	integer	Lifetime duration of the PV system		
perf_ratio	string	Performance ratio of PV system		
lat	string	Latitude of location		
lon	string	Longitude of location		
azimuth	string	Azimuth of panel		
tilt	string	Tilt of panel		

The following output element is generated:

Name	Туре	Abstract
impact	gml	Impact of PV system

The second operation computes a map of environmental impacts for a given area of interest for a PV system and requires the following input parameters:

Name	Туре	Abstract		
boundingBox	BoundingBoxData	The bounding box of the area of interest		
scenario	string	Selection of PV system		
method	string	Environmental impact computation method		
syslife	integer	Lifetime duration of PV system		
perf_ratio	string	Performance ratio of PV system		
azimuth	string	Azimuth of panel		
tilt	string	Tilt of panel		

The following output elements are generated:

Name	Туре	Abstract
OutputContext	URL	The URL to the Web Map Context file containing references to the output Web Map Server layer.

The legacy applications that compute the map service and the point service are written in Python language.

Fig. 8 shows the Web-based runtime environment for the environmental impact assessment WPS on the Toolbox instance deployed on toolbox.webservice-energy.org application server. A screen copy of the WSDL (Web Service Description Language) end-point of the service is overlaid on the figure.

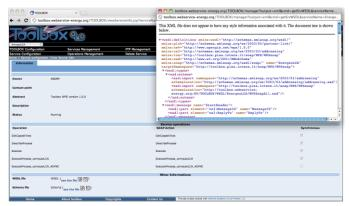


Figure 8: Web-based Toolbox runtime environment for the environmental impact assessment WPS

C. The WebGIS client or "helper application"

Driven by expectations of environmental experts, one of the goals of the AIP-3 scenario was to provide a simple, easy-to-use and accessible geospatial computational service. The WebGIS client or "helper application" has been developed using the GENESIS Geodata Visualization Portlet. This WebGIS client is the means to display on any browser the graphical user interface of the WPS client. This interface includes customized geographic elements for inputs to, and returns from the WPS.

The WebGIS is deployed on the GENESIS Portal solution (http://gppf.genesis-fp7.eu/) and can be accessed over the Internet by any browser. Moreover, the WebGIS client can be either instantiated inside any JSR286-compliant portal or used stand-alone.

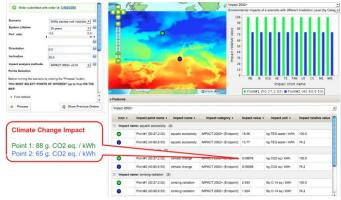


Figure 9: WebGIS client result of environmental impact assessment of a PV system

Fig. 9 illustrates the typical result of the WebGIS for two locations selected by the end-user: one in the North of France and one in the South-East of France. According to input parameters selected by the user, we get a performance of 88 g CO_2 eq/kWh for the North case while the South case has a better performance of 65 g CO_2 eq/kWh. For both selections environmental performances are provided and we have highlighted results for a specific impact issue: climate change. Such a comparison between different locations is very useful to experts and stakeholders to choose an optimal location in order to minimize environmental impacts.

These results are subject to uncertainty related to uncertainties pertaining to input data, inventories and impact models. These uncertainties have been addressed by several authors [28]-[30]. However there is a lack of knowledge on the reliability of the estimates output considering these uncertainties. The main objective when performing LCAs is to compare technologies or scenarios handling therefore comparable levels of uncertainties. Our results are found to be within the range of values published recently by the Intergovernmental Panel on Climate Change (IPCC) report on Renewable Energy Sources and Climate Change Mitigation [31] where greenhouse gas (GHG) performances published in their literature review range mostly from 30 to 80 g CO₂ eq/kWh.

VI. CONCLUSIONS

The GEOSS AIP-3 scenario has provided the opportunity to implement and deploy a set of interoperable components (OGC/CSW Catalogue, OGC/WPS - OGC/WMS Web Services and WebGIS client) based on GEOSS recommendations.

The methodology adopted by GEOSS suggests that the potential resource provider should consider Societal Benefit Area (SBA) relevance, use transverse engineering use cases, write scenario events description and identify GEOSS-defined actors. It greatly helps our team to better focus on key points ensuring a smooth and straightforward development of GEOSS compatible and interoperable components.

The components developed in the AIP-3 scenario framework have proven to fully interact with the GEOSS Common Infrastructure (GCI) core components (Component and Service Registry, Clearinghouse and GEO Portal) illustrating interoperability concept through real user-driven approach.

For nearly a year now, the AIP-3 scenario has proven to be a great dissemination vector regarding assessment of environmental impacts relating to scenarios of deployment of PV power systems.

Finally it strengthens concepts and developments efforts towards standard and interoperable components carried out into the EnerGEO and GENESIS projects funded by the European Commission FP7 that have teamed for this GEOSS-supported action.

ACKNOWLEDGMENT

The authors thank the European Commission FP7 funded projects EnerGEO (http://www.energeo-project.eu) and GENESIS (http://www.genesis-fp7.eu) for their support in the framework of the GEOSS AIP-3 pilot project, leading to the implementation of GEOSS compliant components that are the foundation of this article.

REFERENCES

- Greenpeace and European Renewable Energy Council (EREC), Energy [r]evolution A Sustainable Global Energy Outlook. Greenpeace International, European Renewable Energy Council (EREC), 2008.
- [2] M. B. McElroy, Xi Lu, C. P. Nielsen, and Yuxuan Wang, "Potential for wind-generated electricity in China," *Science*, vol. 325, pp. 1378-1380, 2009.
- [3] Lenzen, M., Munksgaard, J., "Energy and CO2 life-cycle analyses of wind turbines--review and applications," *Renewable Energy*, vol. 26 (3), pp. 339-362, 2002.
- [4] Pacca S., Sivaraman, D., and Keoleian, GA., "Parameters affecting the life cycle performance of PV technologies and systems," *Energy Policy*, vol. 35, pp. 3316-3326, 2007.
- [5] Blanc, I., Beloin-Saint-Pierre, D., Payet, J., Jaquin, P., Adra, N., Mayer, D., "Espace-PV: key sensitive parameters for environmental impacts of grid-connected PV systems with LCA," in *Proc.* 23rd *European Photovoltaïc Solar Energy Conference*, 1-5 September 2008, Valencia, Spain, ISBN 3-936338-24-8, pp. 3779-3781. doi: 10.4229/23rdEUPVSEC2008-6DV.5.9, 2008.
- [6] Jungbluth N., Tuchschmid M. and de Wild-Scholten MJ, "Life Cycle Assessment of Photovoltaics: Update of ecoinvent data v2.0", [Online] Available: http://www.esuservices.ch/fileadmin/download/jungbluth-2008-LCA-PV-web.pdf], 2008.
- [7] Möller, B., "Continuous spatial modeling to analyse planning and economic consequences of offshore wind energy," *Energy Policy*, 39, pp. 511-517, 2011.
- [8] Sliz-Szkliniarz, B., Vogt, J., "GIS-based approach for the evaluation of wind energy potential: A case study for the Kujawsko-Pomorskie Voivodeship," *Renewable and Sustainable Energy Reviews*, vol. 15, pp. 1696-1707, 2011.

- [9] Mari, R., Bottai, L., Busillo, C., Calastrini, F., Gozzini, B., Gualtieri, G., "A GIS-based interactive web decision support system for planning wind farms in Tuscany(Italy)," *Renewable Energy*. 36, pp. 754-763, 2011.
- [10] Khalsa, S., Nativi, S., Geller, G.N., "The GEOSS interoperability process pilot project (IP3)," *IEEE Trans. Geosciences Rem. Sens.*, vol.47, no.1, pp.80-91, Jan. 2009.
- [11] CEOS Interoperability Handbook, 2008. [Online]. Available: http://wiki.ieee-
- earth.org/Documents/CEOS_WGISS_Interoperability_Handbook [12] GEOSS Architecture Implementation Pilots, 2011. [Online]. Avaliable: http://www.ogcnetwork.net/AIpilot
- [13] Menard, L., "Energy Scenario," in *Engineering Report*, GEO Architecture Implementation Pilot, Phase 3, 2011 [Online]. Available: http://www.ogcnetwork.net/pub/ogcnetwork/GEOSS/AIP3/document s/AIP-3-Energy-Scenario-ER-FINAL.pdf.
- [14] Concept of Operation of the GEOSS Common Infrastructure, 2008. [Online] Available: http://www.earthobservations.org/documents/excom/ec14/09_Concep t%20of%20Operations%20Document%20GEOSS%20Common%20I nfrastructure.pdf
- [15] GEOSS Strategic Guidance for Current and Potential Contributors, 2007. [Online]. Available: http://www.earthobservations.org/documents/portal/25_Strategic%20 Guidance%20Document.pdf
- [16] GEOSS 10 years implementation plan reference document, 2005. [Online]. Available: http://www.earthobservations.org/documents/10-Year%20Plan%20Reference%20Document.pdf
- [17] Blanc, Ph., Gschwind, B., Lefèvre, M., Wald, L., "The HelioClim project: Surface solar irradiance data for climate applications," *Remote Sensing*, 3, pp. 343-361; doi: 10.3390/rs3020343, 2011.
- [18] ecoinvent Centre, 2010. ecoinvent Data v2.2. ecoinvent Reports No.1-25. Swiss Centre for Life Cycle Inventories, [Online]. Available: from: www.ecoinvent.org.
- [19] Ménard, L., Gschwind, G., Blanc, I., Beloin-Saint-Pierre, D., Wald, L., Blanc, Ph., Hischier, R., Smolders, S., Gianfranceschi, S., Bonot, S., Gilles, M., Mittlboeck, M., "Assessment of environmental impact of electricity production by photovoltaic system using GEOSS recommendation on interoperability," EnviroInfo, 5-7 October 2011, Ispra, Italy.
- [20] GENESIS, "GENeric European Sustainable Information Space for environment," European Commission FP7 funded project, 2008-2011. [Online]. Available: http://www.genesis-fp7.eu
- [21] EnerGEO, "Earth observation for monitoring and assessment of the environmental impact of energy use," European Commission FP7 funded project, 2009-2013. [Online]. Available: http://www.energeoproject.eu
- [22] The OpenGIS Web Map Service Interface Standard WMS, [Online]. Available: http://www.opengeospatial.org/standards/wms
- [23] OpenGIS Catalogue Service Implementation Specification, [Online]. Available: http://www.opengeospatial.org/standards/cat
- [24] The OpenGIS Web Processing Service WPS Interface Standard, [Online]. Available: http://www.opengeospatial.org/standards/wps
- [25] Schut, P., "OpenGIS Web Processing Service specification," OGC document number 05-007r7, 2007.
- [26] Percivall G., Menard L., Chung L.K., Nativi S., Pearlman J., "Geoprocessing in cyber-infrastructure: Making the Web an easy to use geospatial computational platform," 34th International Symposium for Remote Sensing of the Environment, Sydney, Australia, 2011.
- [27] INSPIRE Metadata Implementing Rules EN ISO 19115 and EN ISO 19119, [Online]. Available: http://inspire.jrc.ec.europa.eu/reports/ImplementingRules/metadata/M
- D_IR_and_ISO_20090218.pdf, 2009.
 Heijungs, R. "Identification of key issues for further investigation in
- [25] Heljungs, R. Identification of Rey issues for further investigation in improving the reliability of life-cycle assessments," Journal of Cleaner Production, 4, 3-4, pp. 159-166, 1996.
- [29] Maurice, B., Frischknecht, R., Coelho-Schwirtz, V., Hungerbühler, K., "Uncertainty analysis in life cycle inventory : Application to the production of electricity with French coal power plants," Journal of Cleaner Production, 8, 2, pp. 95-108, 2000.
 [30] Lloyd S. M., Ries R., "Characterizing, Propagating, and Analyzing
- [30] Lloyd S. M., Ries R., "Characterizing, Propagating, and Analyzing Uncertainty in Life-Cycle Assessment: A survey of quantitative approaches." Journal of Industrial Ecology, 11, 1, pp. 161-179, 2007.
- [31] Moomaw W., Burgherr P., Heath G., Lenzen M., Nyboer J., Verbruggen A., Annex II: Methodology. In IPCC Special Report on Renewable Energy Sources and Climate Change Mitigation [O. Edenhofer, R. Pichs-Madruga, Y. Sokona, K. Seyboth, P. Matschoss, S. Kadner, T. Zwickel, P. Eickemeier, G. Hansen, S. Schlömer, C.

von Stechow (eds)], Cambridge University Press, Cambridge, United Kingdom and New York, NY, USA, IPCC 2011], 2011.

Lionel Menard holds a Master degree in Information Systems Management from the University of Nice Sophia Antipolis, Nice, France.

Since 1994, he has been working as software architect on numerous EC research projects in energy and Earth observation domains.

Since 2006 he has been involved in the development of the Global Earth Observation System of Systems and he has lead team development contrubuting to GEOSS Architecture Implementation Pilots phases.

Isabelle Blanc received her M.Sc. degree in Mechanical Enginneering at the University of Wisconsin, in the USA in 1985, her Ph.D. degree at Ecole des Mines de Paris, in 1991, and the "Habilitation à diriger la recherche" on "Environmental impact assessment of energy pathways : towards an integrated approach" at the University of Savoie, France, in 2010.

Since 2010, she has been a Professor at MINES ParisTech, Sophia Antipolis, France and she is focusing her own research in the environmental assessment of energy systems.

Didier Beloin-Saint-Pierre received his first M.S. degree in mechanical engineering from Sherbrooke University, Canada, in 2008. The subject of this M.S. degree was on microfabrication of PEM fuel cell electrodes. His second M.S. degree on renewable energy was part of a european formation and was awarded by Loughborough University, England, in 2008.

Since 2009, he has been a PhD student at the MINES ParisTech, Sophia Antipolis, France. The focus of his research is on Life Cycle Assessment modeling and its application to the energy production field.

Benoit Gschwind received his Ph.D. degree in computer science at MINES ParisTech in 2009.

Since 2010 he has been working as a research engineer at MINES ParisTech focusing on research and development of Web services in the fields of energy and environment.

Lucien Wald received the M.S. degree in theoretical physics from the University of the Mediterranean Aix-Marseille II, Marseille, France, and Paris VI University, Paris, France, in 1977 and the Ph.D. degree and the Doctorat d'Etat ès Sciences on the applications of remote sensing to oceanography from the Université du Sud Toulon-Var, Toulon, France, in 1980 and 1985, respectively.

Since 1991, he has been a Professor at the MINES ParisTech, Sophia Antipolis, France. He is focusing his own research in applied mathematics and meteorology.

Prof. Wald is the recipient of the Autometrics Award in 1998 and the Erdas Award in 2001 for articles on data fusion. His career in information technologies has been rewarded in 1996 by the famous French Blondel Medal.

Philippe Blanc was graduated from the Ecole Nationale Supérieure des Télécommunications de Bretagne (France) in 1995 with a signal and image processing specialization.

In 1999, he obtained a Ph.D. in Signal, Automatic and Robotics from the MINES ParisTech.

He worked for 9 years in the Research Department of Thales Alenia Space in projects related to Earth observation and spaceborne systems.

Since 2007, he has been working as a senior scientist in the Center for Energy and Processes of MINES ParisTech, in Sophia Antipolis. He is the head of the research group "Observation, Modeling, Decision".

Thierry Ranchin (M'01) received the Ph.D. degree in the field of applied mathematics from the University of Nice Sophia Antipolis, Nice, France, in 1993 and the "Habilitation à diriger les recherches," in 2005.

Since November 2007, he is the deputy director of the Centre for Energy and Processes at the MINES ParisTech, Sophia Antipolis, France.

He is the Co-chair of the Energy Community of Practices and member of the GEO Societal Benefit Board and Institutions and Development Implementation Board of the Global Earth Observation System of Systems initiative. Prof. Ranchin is the recipient of the Autometrics Award in 1998 and the Erdas Award in 2001 from the American Society for Photogrammetry and Remote Sensing for articles on data fusion.

Roland Hischier holds a masters degree in natural sciences from the Swiss Federal Institute of Technology (ETH) Zürich.

Currently he is doing a PhD at Empa & ETH in the area of LCA and Nanotechnology.

In addition he is deputy manager of the ecoinvent Centre, the homebase of the international life cycle inventory database ecoinvent.

S. Gianfranceschi received his M.S. degree in Engineeringat at the "Department of Information Engineering: Electronics, Information Theory, Telecommunications" of the University of Pisa, in 2000.

Since 2000 he is working in the Space division at INTECS an Italian company. INTECS provides leading-edge software technologies to support the major European and Italian organisations in the design and implementation of advanced electronic systems for the Defence, Space and Civilian markets.

In Intecs he was responsible of many Earth Observation and GIS related projects.

Since 2007 INTECS is part of OGC and S. Gianfranceschi is following the standardization of specifications like SOS, WPS and CSW.

Steven Smolders received his M.S. degree in Civil Engineering from the KU Leuven, Belgium in 1997.

Since then he focuses on the development of web-enabled Geographic Information Systems.

He is currently leading the GeoICT software development team at GIM nv.

Marc Gilles received the MSc in Mathematics at the Catholic University of Louvain-La-Neuve, Belgium, in 1981 and the MSc in Computer Sciences at the same university in 1984.

Since 1989, he has been working as Software Architect and Project Manager on various ESA and EC operational and research projects in the Earth Observation domain.